COMMUNITY LAND MANAGEMENT PLAN

HILTON HOTEL SITE

April 2024



TABLE OF CONTENTS

1.	Introduction	. 1
2.	The Hilton Hotel Site	. 1
3.	Details of the Community Land Management Plan	4
4.	Public consultation	. 5
5.	Certificates of Titles	6

FIGURES

Figure 1: Hilton Hotel Site locality map	2
Figure 2: Aerial photo delineating Hilton Hotel Site community land boundary	3
Figure 3: Certificate of Title Volume 6135 Folio 746	6
Figure 4: Certificate of Title Volume 6135 Folio 747	8
Figure 5: Certificate of Title Volume 6135 Folio 748	10

1. INTRODUCTION

Section 199 of the *Local Government Act 1999 (SA)* requires a council to manage Community Land in accordance with a management plan for the land. Land owned by a council or under a council's care, control and management is classified as Community Land.

The Hilton Hotel Site is Community Land owned by the Corporation of the City of Adelaide under the care and control of the City of Adelaide (the Council).

The management plan is referred to as the Hilton Hotel Site Community Land Management Plan (CLMP).

Section 196 of the *Local Government Act 1999 (SA)* sets out the structure and content and other matters relevant to the CLMP.

The CLMP has been prepared in accordance with that Section of the *Local Government Act* 1999 (SA).

Section 197 of the *Local Government Act 1999 (SA)* specifies the public consultation process associated with the development of the CLMP.

2. THE HILTON HOTEL SITE

The Hilton Hotel Site is situated on the corner of Victoria Square and Grote Street (south-western corner).

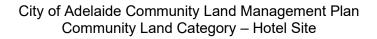
The Hilton Adelaide building is located on the site, and the hotel is part of the Hilton Hotels Corporation chain. The hotel is part of the Adelaide Central Market Precinct.

A locality map showing the Hilton Hotel Site is presented in Diagram 1.

An aerial photo delineating the community land boundary of the Hilton Hotel Site is presented in Diagram 2.



Figure 1 – Hilton Hotel Site locality map



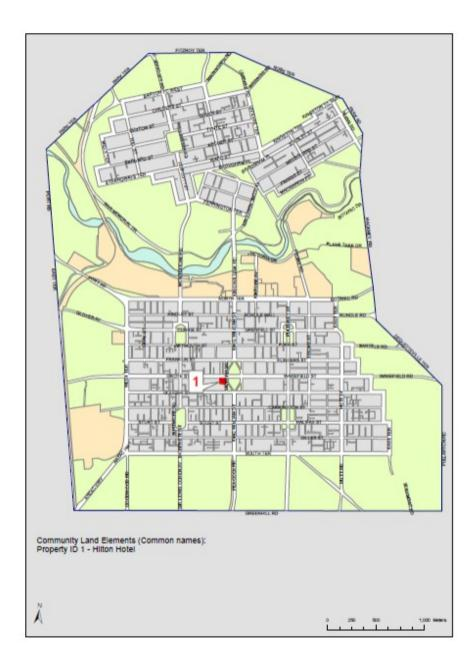
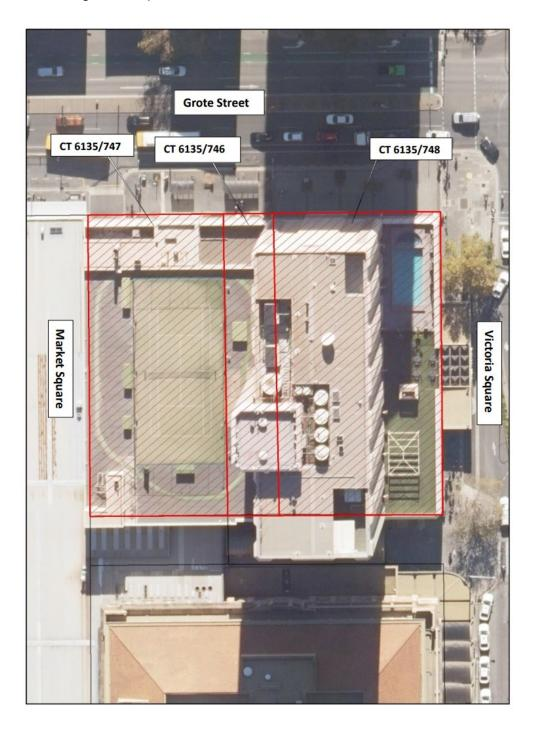




Figure 2 – Aerial photo delineating Hilton Hotel Site community land boundary

City of Adelaide Community Land Management Plan Community Land Category – Hotel Site

Hilton Hotel Site Legal Description -CT 6135/747, CT 6135/746 & CT 6135/748



3. DETAILS OF THE COMMUNITY LAND MANAGEMENT PLAN

3.1 Property Identification (Section 196(3)(a) of the Local Government Act 1999 (SA))

Name of Property:	Hilton Hotel Site
Location:	221-237 Victoria Square, Adelaide
Certificates of Title:	Volume 6135/ Folio 748 Volume 6135/ Folio 746 Volume 6135/ Folio 747
Current Use:	Site of the Hilton Adelaide building

3.2 Owner (Section 196(4))

The land is owned in fee simple by the Corporation of the City of Adelaide and subject to a long-term lease with a third party.

233 Victoria Square Hotel Pty Ltd, and its successors in title, is the Lessee for the period ending 6/11/2121. The lease comprises two leases granted by the Corporation of the City of Adelaide to 233 Victoria Square Hotel Pty Ltd being Lease 4660086 and 4660086A. While there are two leases there is only one lease document which references both lease registration numbers. Accordingly, both leases are on exactly the same terms and are referred to as the 'lease'.

3.3 Purpose for which the land is held (Section 196(3)(b))

The land is held as a site for an Upper Upscale Hotel.

3.4 Objectives for management of the land (Section 196(3)c)

To ensure the land is managed in accordance with the Ground Lease.

3.5 Policies related to the management of the land (Section 196(3)c) and 196(5))

The management plan is consistent (as far as practicable) with Council's relevant plans and policies about conservation, development and use of the land.

3.6 Management arrangements (Section 196(3)c))

The land is managed in accordance with the Ground Lease. The lessee is responsible for all fees and charges associated with the land, and all matters dealing with statutory compliance. The consent of the landowner (the Council) is required for any sub-lease arrangement by the lessee.

3.7 Performance targets and measures (section 196(3)(d))

The performance of the land will be measured by the management and operational criteria of the lease arrangement.

4. CERTIFICATES OF TITLE

Figure 3 - Certificate of Title Volume 6135 Folio 746

LAND		Product	Register Search Plus (CT 6135/746)
SERVICE	9	Date/Time	11/01/2023 10:39AM
SA	0	Customer Reference	AB ADELAIDE
Contraction of the second seco		Order ID	20230111002110
REAL PROPERTY ACT, 1888	The Registrar-General certifies that this Titl maintained in the Register Book and other	e Register Search displays notations at the time of se	s the records arching.



Certificate of Title - Volume 6135 Folio 746

Parent Title(s)	CT 5141/103				
Creating Dealing(s)	DDA 12105562				
Title Issued	10/04/2014	Edition	2	Edition Issued	11/05/2022

Estate Type

FEE SIMPLE

South Australia

Registered Proprietor

THE CORPORATION OF THE CITY OF ADELAIDE OF GPO BOX 2252 ADELAIDE SA 5001

Description of Land

ALLOTMENT 2 FILED PLAN 11611 IN THE AREA NAMED ADELAIDE HUNDRED OF ADELAIDE

Easements

NIL

Schedule of Dealings

Dealing Number	Description
4660086	LEASE TO 233 VICTORIA SQUARE HOTEL PTY. LTD. (ACN: 655 433 711) COMMENCING ON 14/11/1980 AND EXPIRING ON 06/11/2079
10873074	CAVEAT BY 3GIS PTY. LTD. OVER LEASE 4660086 OVER PORTION (B IN GP 208/2000)
13799688	MORTGAGE OF LEASE 4660086 TO JUDO BANK PTY. LTD. (ACN: 615 995 581)

Notations

Dealings Affecting Title	NIL	
Priority Notices	NIL	
Notations on Plan NIL		
Registrar-General's Notes		
PLAN FOR LEASE PURPOSES VIE	E G208/2000	
Administrative Interests	NIL	



Community Land Management Plan – Hilton Hotel Site



Product	Register Search Plus (CT 6135/746)
Date/Time	11/01/2023 10:39AM
Customer Reference	AB ADELAIDE
Order ID	20230111002110

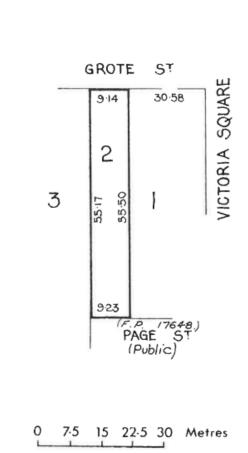


Figure 4 - Certificate of Title Volume 6135 Folio 747

	S	Date/Time Customer Reference		Plus 7AM 10
REAL PROPERTY ACT, 1886 South Australia	The Registrar-General certifies that this Title R maintained in the Register Book and other not	egister Search display ations at the time of se	rs the records ∌arching.	AND THE REAL
Certificate	of Title - Volume 6135 Folio 7	47		

11/05/2022

Parent Title(s) CT 5207/32	Parent Title(s)	CT 5207/32
----------------------------	-----------------	------------

Creating Dealing(s) DDA 12105562

Title Issued	10/04/2014	Edition	2	Edition Issued

Estate Type

FEE SIMPLE

Registered Proprietor

THE CORPORATION OF THE CITY OF ADELAIDE OF GPO BOX 2252 ADELAIDE SA 5001

Description of Land

ALLOTMENT 11 FILED PLAN 112202 IN THE AREA NAMED ADELAIDE HUNDRED OF ADELAIDE

Easements

TOGETHER WITH RIGHT(S) OF WAY OVER THE LAND MARKED A APPURTENANT ONLY TO THE LAND MARKED $\rm X$

Schedule of Dealings

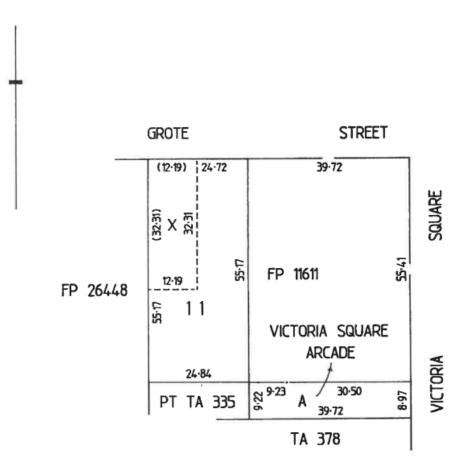
Dealing Number Description		1
4660086 LEASE TO 2 14/11/1980		233 VICTORIA SQUARE HOTEL PTY. LTD. (ACN: 655 433 711) COMMENCING ON AND EXPIRING ON 06/11/2079
13799688	MORTGAG	E OF LEASE 4660086 TO JUDO BANK PTY. LTD. (ACN: 615 995 581)
Notations		
Dealings Affecting Title		NIL
Priority Notices		NIL
Notations on Plan		NIL
Registrar-General's Notes		
APPROVED F11611		
Administrative Interests		NIL






Product	Register Search Plus (CT 6135/747)
Date/Time	11/01/2023 11:17AM
Customer Reference	AB ADELAIDE
Order ID	20230111002740

This plan is scanned from Certificate of Title 1615/67 See title text for easement details.



0 7.5 15 22.5 30 Metres

Figure 5 - Certificate of Title Volume 6135 Folio 748



Certificate of Title - Volume 6135 Folio 748

10/04/2014

Parent Title(s) CT 5206/849

Creating Dealing(s) DDA 12105562

Title Issued

Edition 5

Edition Issued 11/05

11/05/2022

Estate Type

FEE SIMPLE

Registered Proprietor

THE CORPORATION OF THE CITY OF ADELAIDE OF GPO BOX 2252 ADELAIDE SA 5001

Description of Land

ALLOTMENT 1 FILED PLAN 11611 IN THE AREA NAMED ADELAIDE HUNDRED OF ADELAIDE

Easements

TOGETHER WITH RIGHT(S) OF WAY OVER THE LAND MARKED A APPURTENANT ONLY TO THE LAND MARKED ${\rm Y}$

Schedule of Dealings

Dealing Number	Description		
4660086A	LEASE TO 233 VICTORIA SQUARE HOTEL PTY. LTD. (ACN: 655 433 711) COMMENCING ON 14/11/1980 AND EXPIRING ON 06/11/2079		
10873073	CAVEAT BY 3GIS PTY. LTD. (ACN: 111 440 307) OVER LEASE 4660086A OVER PORTION (A AND B IN G208/2000)		
13799689	MORTGAG	E OF LEASE 4660086A TO JUDO BANK PTY. LTD. (ACN: 615 995 581)	
Notations			
Dealings Affecting	Title	NIL	
Priority Notices		NIL	
Notations on Plan		NIL	
Registrar-General's Notes			2

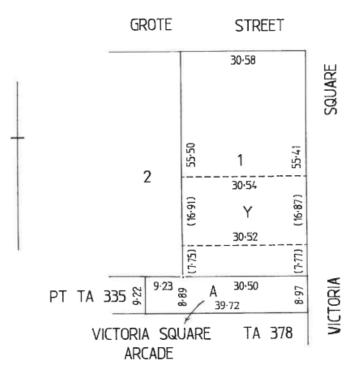
PLAN FOR LEASE PURPOSES VIDE G208/2000

Administrative Interests NIL



Product	
Date/Time	
Customer Reference	
Order ID	

Register Search Plus (CT 6135/748) 11/01/2023 10:35AM AB ADELAIDE 20230111002034



0 7.5 15 22.5 30 Metres